# TRAFFIC & PARKING BOARD PUBLIC HEARING

October 24, 2022 City Hall – Alexandria, VA Hybrid meeting will start at 7:00 PM



#### Welcome!

#### **Public Hearing:**

Board will receive comments from the public in-person and via Zoom

#### Three Ways to Speak:

- Via e-mail: signed up in advance
- In-person: use sign-up form at back of the room
- Via Zoom: use 'Raise Hand' feature in Zoom
  - \*9 with phone audio

#### Agenda: October 24, 2022

#### **Welcome & Introductions**

- Deferrals and Withdrawals
- 2. Approval of Minutes
- Written Staff Updates & Public Hearing Follow-up
- Public Discussion Period

#### **Consent Items:**

- Curbside Pick-up and Loading Zone –
   800 block of King Street
- Parking Restrictions 600 block of S.Pickett Street (Pickett Street Plaza)

#### **Public Hearing Items:**

- Street Closure Unit Block of King Street
- Traffic Change Duke Street Traffic Mitigation Pilot Program
- Stop Signs Administrative Approval Process

#### **Information Items:**

- 10. Staff Updates:
  - FY 2024 Budget Priorities
  - Update on upcoming change to Curb Cut Process
  - 2023 Meeting Calendar
- 11. Commissioner Updates

#### Approval of the Minutes

# Written Updates & Public Hearing Follow-Up

#### Public Discussion Period

This period is restricted to items not listed on the docket

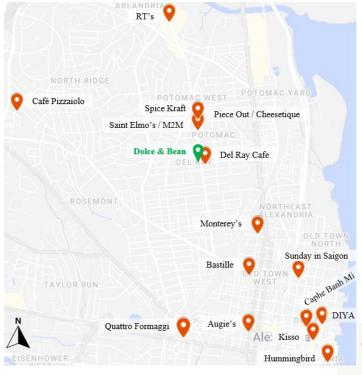
# Curbside Pick-up and Loading Zone – 800 block of King Street

Agenda Item 5

Presenter: Mr. Devilliers



#### **PUDO Zones**



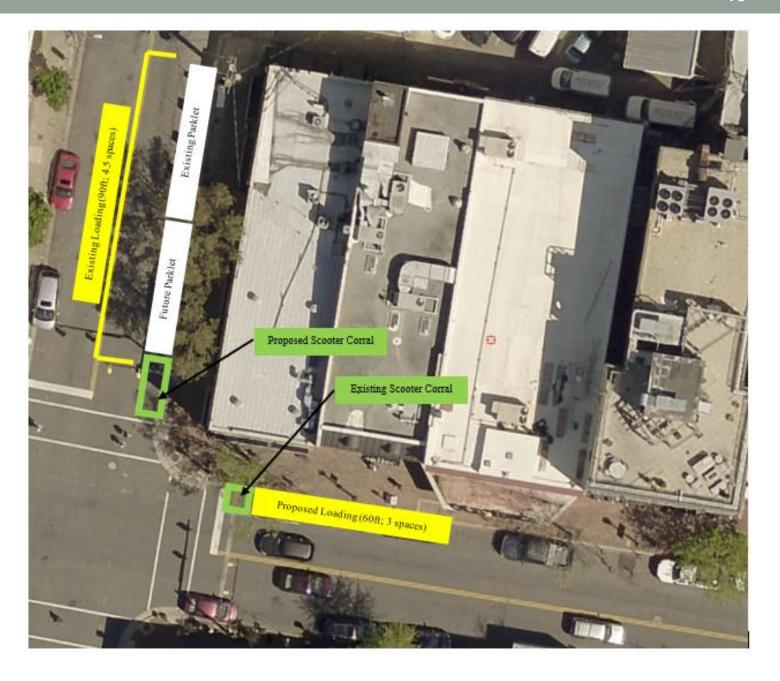


#### Curb Space Prioritization Framework

Priority:	Residential	Main Streets	Office & Commercial	Warehouse & Industrial
1: High		City Plan Priorities		
2	Access for People	Access for People	Access for People	Access for Goods
3	Parking	Access for Goods	Access for Goods	Access for People
4	Access for Goods	Activation	Parking	Parking
5: Low	Activation	Parking	Activation	Activation

#### Recommendation

Recommend the Director of T&ES move the loading zone on the 100 block of N. Alfred Street to the 800 block of King Street once Sweetgreen obtains a Right of Way – Parklet Permit in 2023.

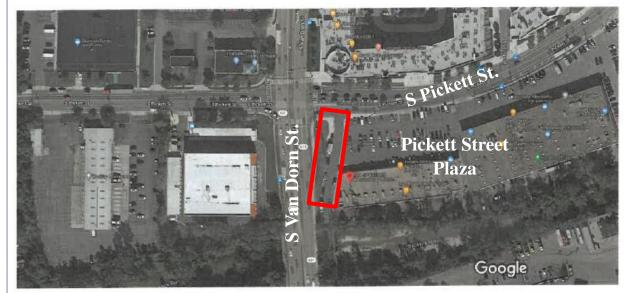


# Parking Restrictions – 600 block of S. Pickett Street (Pickett Street Plaza)

Agenda Item 6

Presenter: Mr. Devilliers







#### Recommendation

That the Board recommend the Director of T&ES restrict parking along the public service lane west of the Pickett Street Plaza shopping center (628-684 S. Pickett Street) to 2 hours, 8:00 AM to 9:00 PM, daily.

#### Street Closure – Unit Block of King Street

Agenda Item 7

Presenter: Mr. Ziemann



# Permanent Closure (Pedestrianization) of the Unit Block of King Street and the Northern Portion of the Strand to Vehicular Traffic

Removal of six parking spaces

Removal of motorcoach parking

Agenda Item #7



• 2012 Waterfront Small Area Plan

#### Background

- 2019-2021 Successful closure of 100 block of King Street to all car traffic
- Pilot Project May through November

#### Permanent Closure

Parking


Motorcoaches



#### Unit Block

- Removal of motorcoach parking
- Removal of 2 parking spaces





#### Strand

- Removal of 4 parking spaces
  - 2 for Vehicle turnaround
  - 2 for Police parking

Moving 1 handicap space farther south

#### Pilot program

#### Three month pilot

• Starting around Memorial Day through Labor Day

#### Close to most vehicles

Except emergency vehicles and maintenance vehicles

Regular stakeholder check-ins

#### Monitoring

#### Evaluation

- Input from residents, businesses, users, and City stakeholders
- Online feedback form
- Qualitative traffic data and Ped date (if available)



#### Advisory Group

- Mobility Services
- RPCA
- Old Town Business
- Traffic Engineering
- Traffic Operations
- Planning and Zoning
- Dept. of Project Implementation
- APD
- Public Works Services
- Fire
- Resource Recovery

#### What we heard

- Fire Access
- Stormwater and manhole access
- Flooding
- Deliveries
- Turnaround
- Close full time



#### **Features**

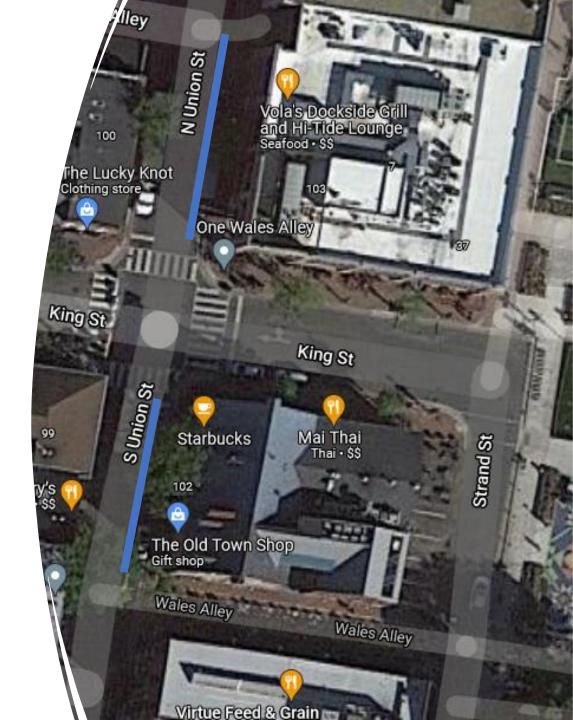
- Outdoor dining in street, sidewalk, and parking
- Options for in-street vendors for activation
- Bicycle Parking
- Programming
- Parklets
- Signage
- Bollards





#### Restaurant Deliveries

- Handled on Union Street
- Has proven adequate
  - Will monitor further



#### Recommendation

 Permanently close (pedestrianize) the Unit Block of King Street and the Northern Portion of the Strand to Vehicular Traffic

Remove six parking spaces

Remove motorcoach parking

### Traffic Change – Duke Street Traffic Mitigation Pilot Program

Agenda Item 8

Presenter: Ms. Orr & Mr. Scolese






# Duke Street Traffic Mitigation Phase II Pilot

Traffic & Parking Board October 24, 2022

### Traffic Mitigation Pilots

# **Project Goals**



Reduce congestion on Duke Street



Reduce cut-through traffic on neighborhood streets




Use data to inform decisions about long-term projects



Improve the quality of life for residents

#### Central Alexandria Traffic Study

Recommendations to reduce cut-through traffic on local streets and advance capital projects



#### Pilot - Phase I

Change signal timing to shift cut-through traffic patterns onto arterial streets and off neighborhood streets

#### Pilot - Phase II

Reinstate signal timing from
Phase I Pilot and restrict access
to Telegraph Road from West
Taylor Run Parkway

#### **Duke Street Transitway**

- Full corridor redesign of Duke Street to provide high capacity tranist along the corridor
- Includes new transit stations, enhanced frequency, signal technology to move people along the corridor
- Could include upgrades to the streetscape, pedestrian and bicycle access depending on design

#### Duke & West Taylor Run Intersection & Access Ramp

- Safety improvements at intersection
- Restrict access from WTR to Telegraph
- Construct new left turn access ramp to Telegraph from eastbound Duke Street

# Roadmap for Duke Street

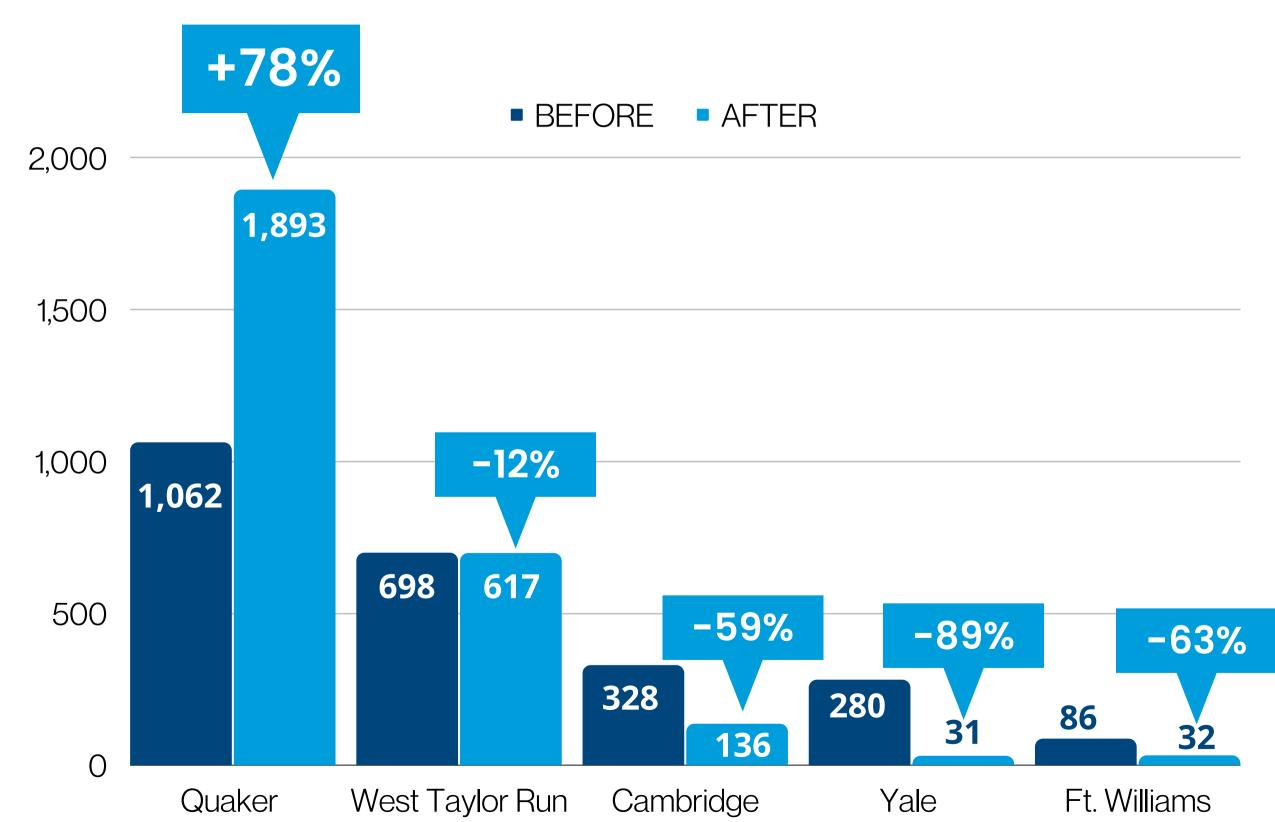
#### Phase I Pilot


streets

#### **Key Findings**

- 41% of cut-through traffic shifted off local
- Cut-through traffic increased by 10% overall
- Travel times usingQuaker Lane were20% faster

# Changes in Cut-Through Traffic Volumes





#### **West Taylor Run Parkway**

- Phase I signal timing in **PM Peak Hours** only
- Restrict access from West Taylor Run Parkway directly onto the Telegraph Road ramp from eastbound Duke Street AT ALL TIMES
- Potential Timing: Ongoing Extend to March 2023

# Traffic Mitigation Pilot - Phase II





#### Phase II Evaluation

#### **Neighborhood Streets**


GOAL: Minimize impact to neighborhood streets by reducing cut-through traffic by 30% from BEFORE period

#### **West Taylor Run**



GOAL: Reduce cut-through traffic volumes on West Taylor Run Parkway by 20%

#### **Duke Street Congestion**



GOAL: Improve travel times and reduce vehicles queues on Duke Street

#### **Traffic Observations**

Regional Traffic

Quaker Lane West Taylor Run Telegraph
Road
Ramp

More cars are on the road with increased congestion

Volume is redirecting to Quaker Ln but with some back-ups

Traffic volumes are down by 35%

Ramp queues are *rolling* with *less* back-ups

#### Continual Engagement & Information Sharing



- CommunityFeedback
- TPB PublicHearing

**WE ARE HERE** 



#### NOVEMBER

- Evaluatemodificationsafter Metroreopens
- Duke and WTRmeeting



#### WINTER

- Initial data analysis
- Evaluate changes



#### **SPRING**

- Pilot Ends
- Evaluation
- PreferredDesigns forTransitway &Intersections

#### **NEXT STEPS**

#### STAFF RECOMMENDATION

That the board approvesthe traffic mitigation pilot extension until March 2023



#### Chinquapin Park Is School Chinquapin Village Chapel Hill Key Dr Ivy Hill Cemetery Janneys Ln Trinity Or Delta Clover College Park S View Cameron Valley Colvin St Witter Recreation Business Centa- D

# Contact & Project Information



703-746-4017



hillary.orr@alexandriava.gov



www.alexandriava.gov/go/2649

#### Stop Signs – Administrative Approval Process

Agenda Item 9

Presenter: Mr. Scolese



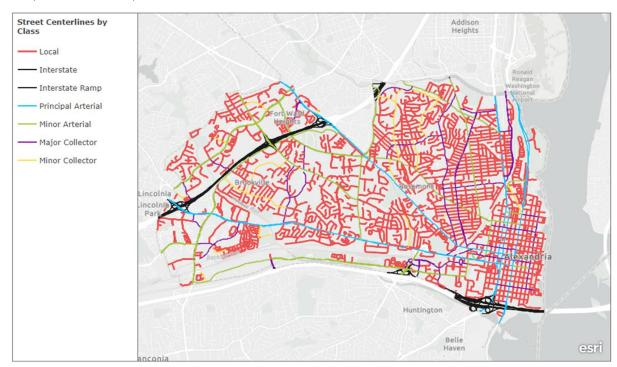
#### Stop Sign Administrative Process Recommendations

- Multi-way Stops Sign Requests
- Unsigned / Yield Control Three-legged Intersections (T-Intersections)

Process recommendation is developed around the MUTCD additional criteria for Multi-way Stops

#### Multi-way Stop Sign Eligibility

- Local-on-local roadway intersections as classified by the most current <u>VDOT's Functional</u> <u>Classification Map AND</u>
  - Roadways approaches are two-lanes only (one-lane in each direction and turn lanes are considered a lane) AND
- Total daily intersection volumes less than 6,000 vehicles per day AND
- The major and minor roadway volume ratio approximately 60:40 AND
- There has been at least one correctable crash within the past five (5) years or:
  - If sight distance standards cannot be met without removing nearby parking spaces, vegetation, structures, or other natural obstacles.



#### Multi-way Stop Sign Ineligible

- Any street other than a local roadway as classified by the most current VDOT's Functional Classification Map
- Intersections within the functional area of a signalized intersection
- Intersections with more than four-legs
- Private streets (the City only maintains public streets)
- Intersections immediately adjacent to fire departments or hospital emergency entrances
- Intersections with funded projects or active studies



Example of intersection within functional area of signal



#### **Additional Considerations**

- The location is near a daily pedestrian generator or on a direct route to a daily pedestrian generator, such as school, park, public facility, or transit stop.
- Intersections with turn restrictions
- Emergency vehicle, schools, bus, and truck routes
- Intersections that are planned to be funded or have previous recommendations (previously studied)
- Intersections spaced less than 100' apart
- Nearby planned or installed traffic calming measures
- One-way streets
- Crash history exceeding the eligible requirements
- Approaching speeds exceeding the speed limit

This is to ensure that a condition above is not impacted negatively from a multi-way stop

#### Neighborhood Support

#### Same requirements as the traffic calming (speed hump) request program

- 70% support of address on the adjacent blocks (One signature per household)
- Condominium and apartment buildings incorporating 25 or more households will not be required to get signatures from all the residents, but rather the written support of the stop sign request by the condominium association or property management company

This is to ensure that the neighborhood characteristics requirement of a multiway stop analysis are met.

#### Unsigned / Yield Control T-Intersections

Staff recommend that requests to install stop signs on the minor street at three-legged intersections (T-intersections) with "Yield"-control or unsigned minor approaches be approved administratively.



#### Recommendation

That the Board approve the administrative process for reviewing local on local stop sign requests.

#### Information Items

#### **STAFF UPDATES**

- FY 2024 Budget Priorities
- Update on upcoming change to Curb Cut Process
- 2023 Meeting Calendar

#### FY 2024 Budget Priorities

- Request from City Manager to provide input on the FY 2024 Budget priorities.
- FY 2023 Feedback from T&PB:
  - Enforcement
  - Parking and Wayfinding Technology
  - Safety Vision Zero, Complete Streets, Safe Routes to School
  - Sidewalk Repair and Expansion
  - Disabled Pedestrians
  - Staffing levels