

Duke Street Transitway

City Council June 27, 2023



Tonight's Agenda

01

Background & Project Goals 02

Process & Engagement Overview

03

Advisory
Group
Preferred
Concept

04

What We're Hearing

05

Next Steps &
Future
Council
Action

Background & Project Goals

Why Duke Street?

Over 3,000 average weekday riders (March 2023)...

~120% of pre-pandemic ridership





...stuck in traffic that is anticipated to increase as the region grows

Volumes projected to increase by 10% by 2030

Why Duke Street?

CHALLENGES

- Traffic congestion
- Cut-through traffic on residential streets
- Safety
- Bus experience

OPPORTUNITIES

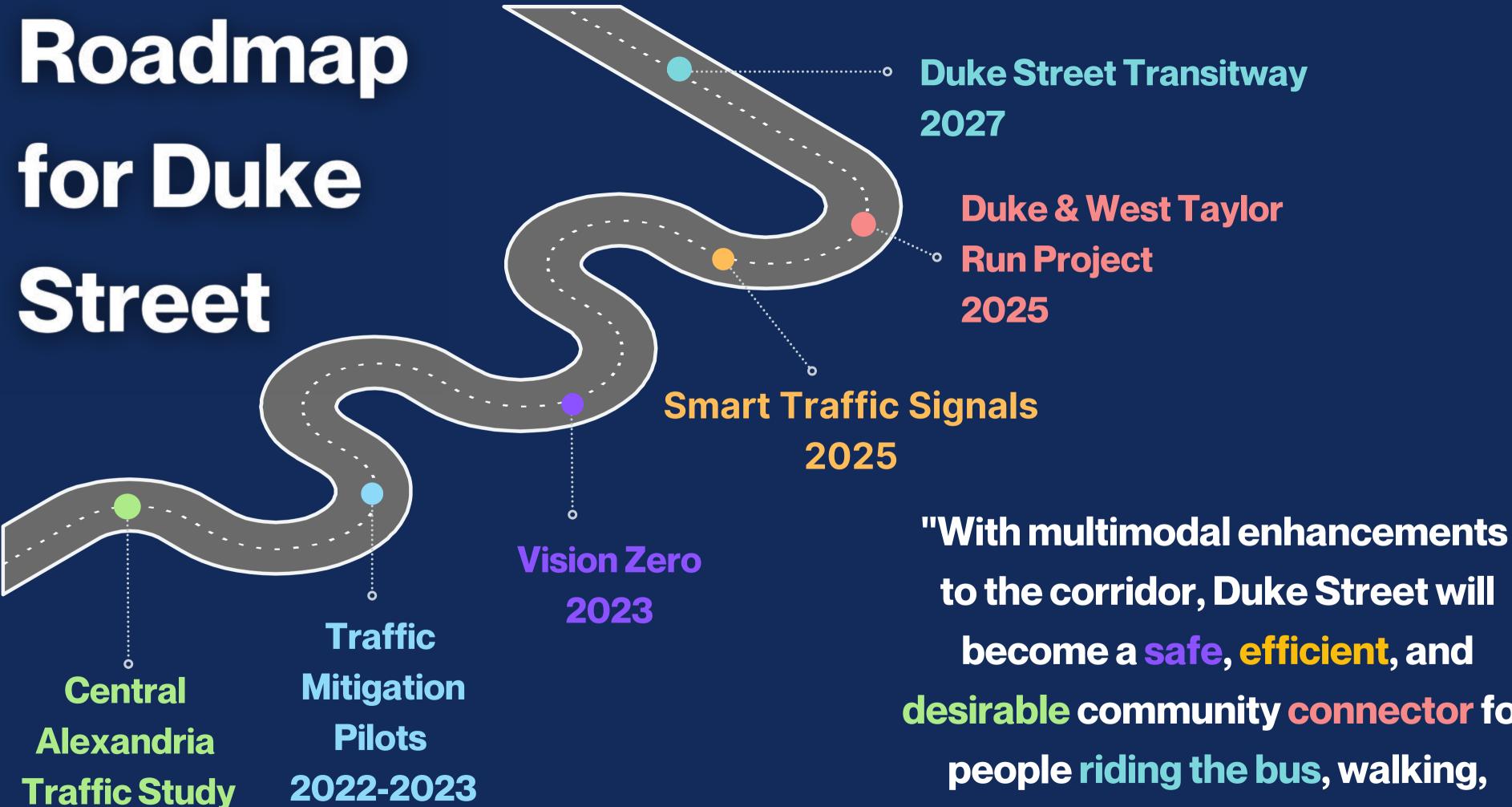
- Improve options for people to use other modes
- Redesign intersections for safety
- Use technology to better manage traffic
- Build on strong transit ridership



Project Alignment with City Goals



- **Equity**
- Mobility Options
- Sustainability
- Congestion Management
- **Safety**



2017

to the corridor, Duke Street will become a safe, efficient, and desirable community connector for people riding the bus, walking, biking, and driving."

On Duke Street, the Transitway could achieve...



UP TO 9.5 MINUTES IN
TRAVEL TIME SAVINGS
FOR BUS RIDERS



UP TO 5 MINUTES
TRAVEL TIME SAVINGS
FOR VEHICLES



70% REDUCTION IN
LEFT TURN CRASHES
CORRIDOR-WIDE



50% REDUCTION IN
PEDESTRIAN CRASHES
AT 29 INTERSECTIONS

DUKE STREET TRANSITWAY TIMELINE

2008

Duke Street
Identified as
future transit
corridor



Transitway
Concept Plans
Approved



- \$12M
 Planning
 funding
 awarded
- \$75M
 Construction funding awarded



Phase I Community
Visioning

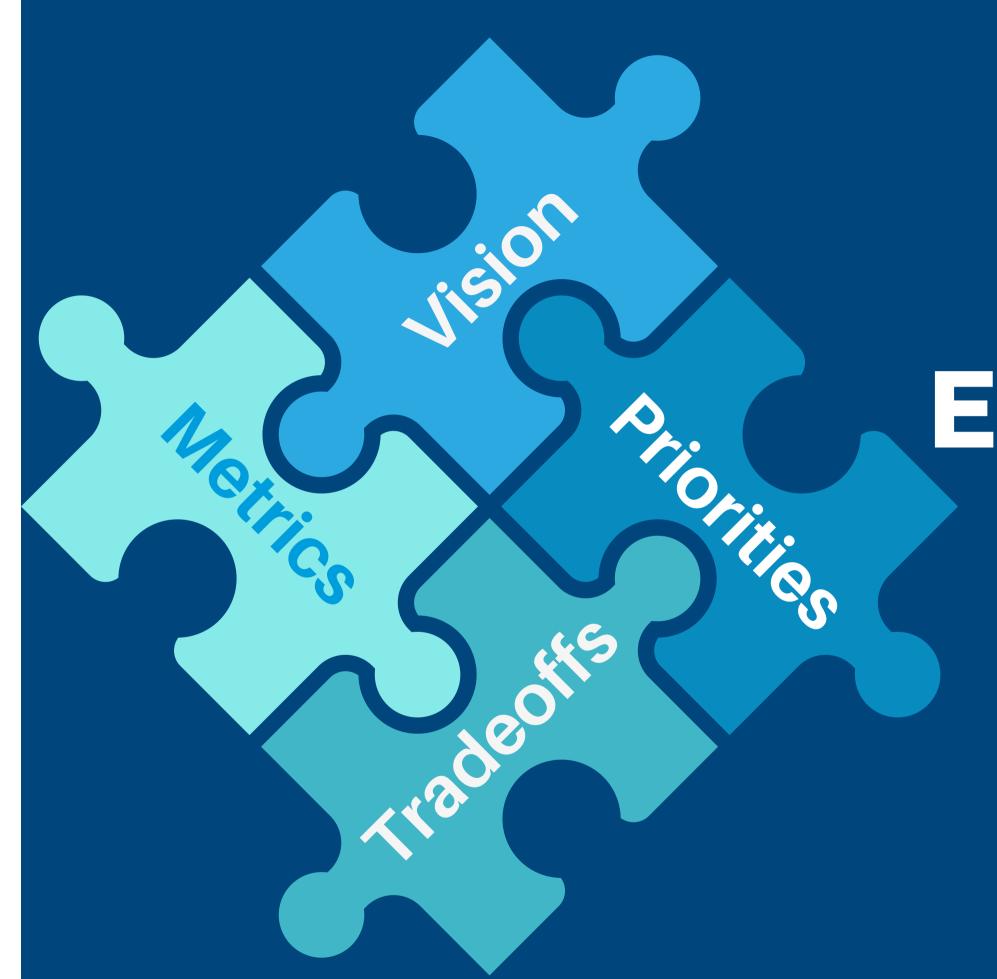


Phase II Concept
Planning Community
Priorities &
Tradeoffs



Phase III -

- ConceptRefinement& CurbFeatures
- CouncilAction



Process & Engagement Overview

Process

PHASE I

PHASE II

PHASE III

NOW

INPUT

- CurrentChallenges
- Future wants
- Priority transit improvements

INPUT

Space and time tradeoffs & priorities on concept ideas

INPUT

- How conceptsaligned with guidingprinciples
- Likes & dislikes

INPUT

Does AG concept align with board/ commission goals & approved plans

Vision & Guiding Principles



Refined Concepts



Preferred Concept & long-term vision

Community Visioning

PHASE I

INPUT

- CurrentChallenges
- Future wants
- Priority transit improvements









Vision & Guiding Principles

Concept Options

PHASE II

INPUT

 Space and time tradeoffs & priorities on concept ideas

Refined Concepts



Maintaining service road access to homes and buffer space

Support for changes that improve bus travel times







Refined Concepts

PHASE III

INPUT

- How concepts aligned with guiding principles
- Likes & dislikes







Preferred Concept & long-term vision





Process

PHASE I

PHASE II

PHASE III

NOW

INPUT

- CurrentChallenges
- Future wants
- Priority transit improvements

INPUT

Space and time tradeoffs & priorities on concept ideas

INPUT

- How conceptsaligned with guidingprinciples
- Likes & dislikes

INPUT

Does AG concept align with board/ commission goals & approved plans

Vision & Guiding Principles

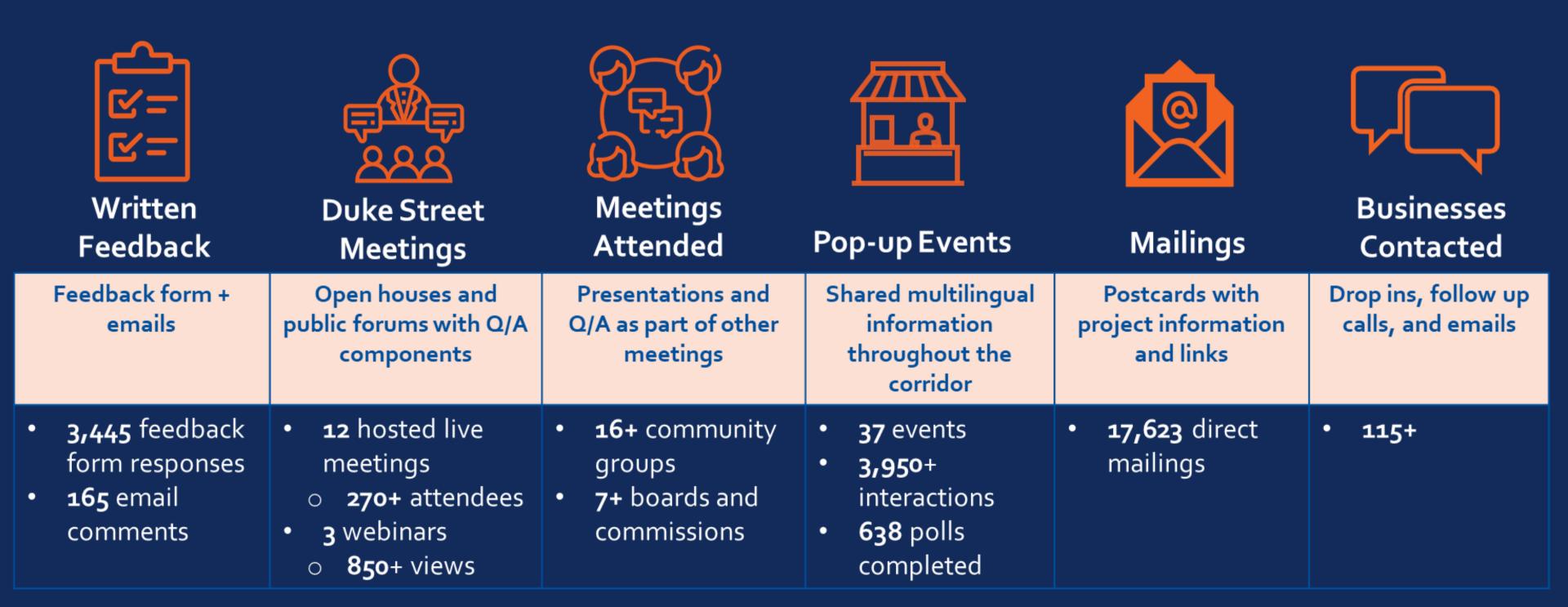


Refined Concepts



Preferred Concept & long-term vision

Outreach Summary



Targeted Outreach



Advisory Group

- May 25, 2023
- April 13, 2023
- March 16, 2023
- February 16, 2023
- December 15, 2022
- November 17, 2022
- September 15, 2022
- August 18, 2022
- June 30, 2022
- June 1, 2022
- April 28, 2022



Civic Groups

- AFCA
- Seminary Ridge
- Seminary Hill
- Wakefield Tarleton
- Cameron Station
 CA
- Cameron Station Dems
- Colonial Village
- Quaker Ridge
- Quaker Village
- Clover College Park
- Longview rep.
- BPAC
- Carlyle Towers
- Agenda Alexandria



Boards and Commissions

- •Commission on Aging
- Commission on Persons with Disabilities
- Transportation Commission
- Traffic & Parking Board
- DASH
- Environmental Policy Commission



Business Outreach

- WEBA
- Chamber of Commerce
- Business
 Development
 Roundtable
- Door-to-door Outreach
- Phone calls



Other Stakeholders

- Alexandria City High School Students
- ACPS staff
- Police
- Fire



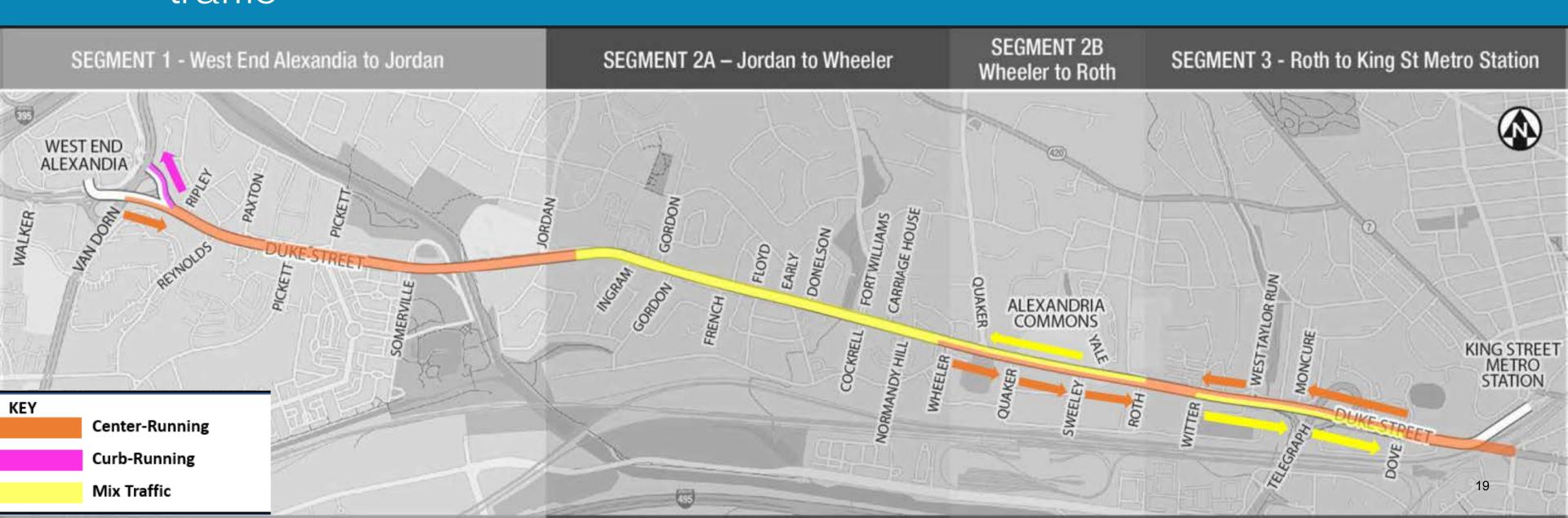
Pop Ups

- Speedy Laundromat
- Beatley Library
- Fun Run @Patrick Henry
- King Street Metro
- Van Dorn
- Jordan St.
- Fox Chase Apts.
- The Mark Apts.
- Ben Brennan
 Park
- The Mark Apts
- Angel Park
- And more.



AG Busway Recommendation - Concept A

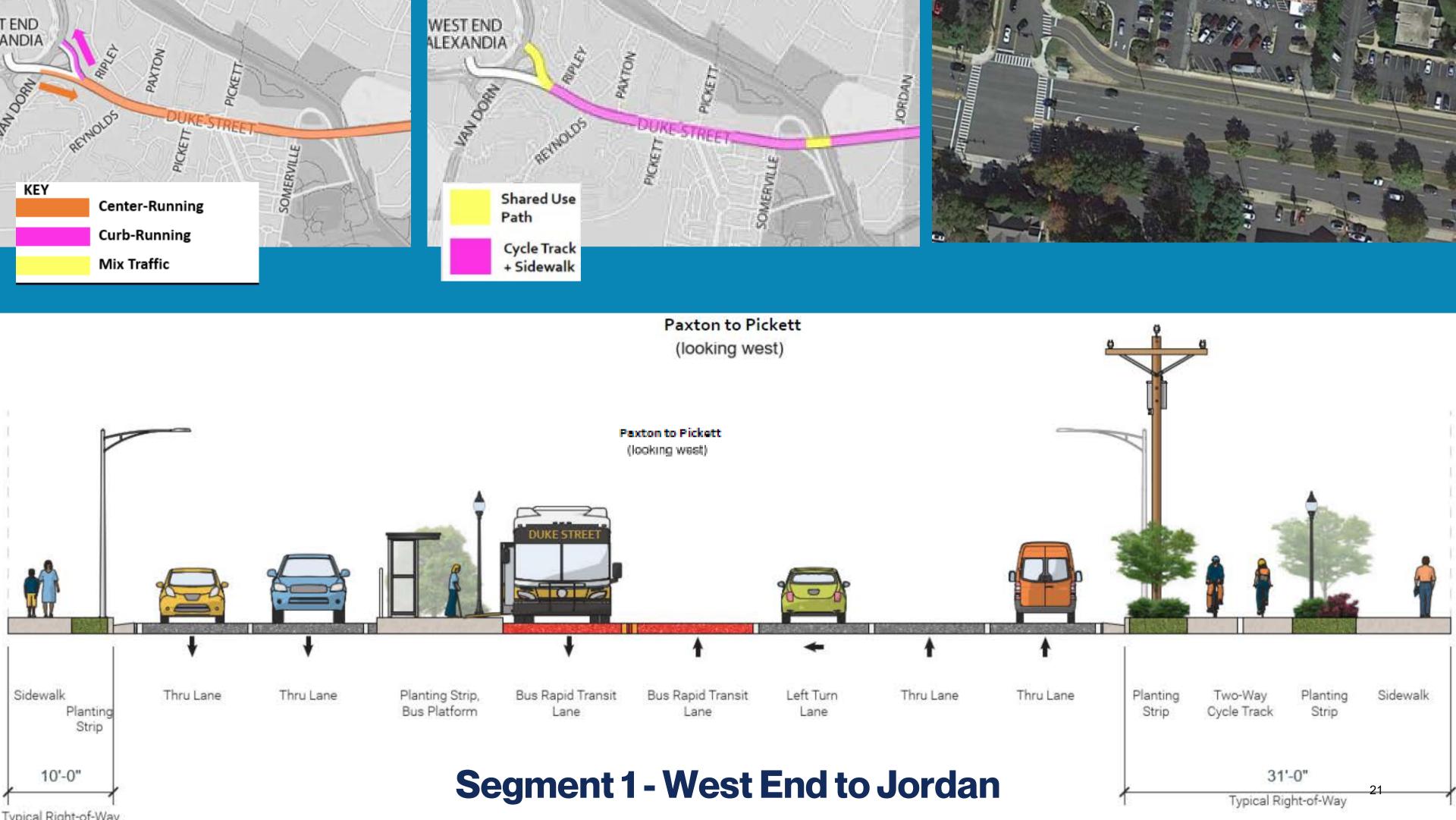
- Signal technology + stop consolidation + dedicated lanes to optimize bus service
- If cost becomes an issue near term, Roth-Quaker could become mixed traffic

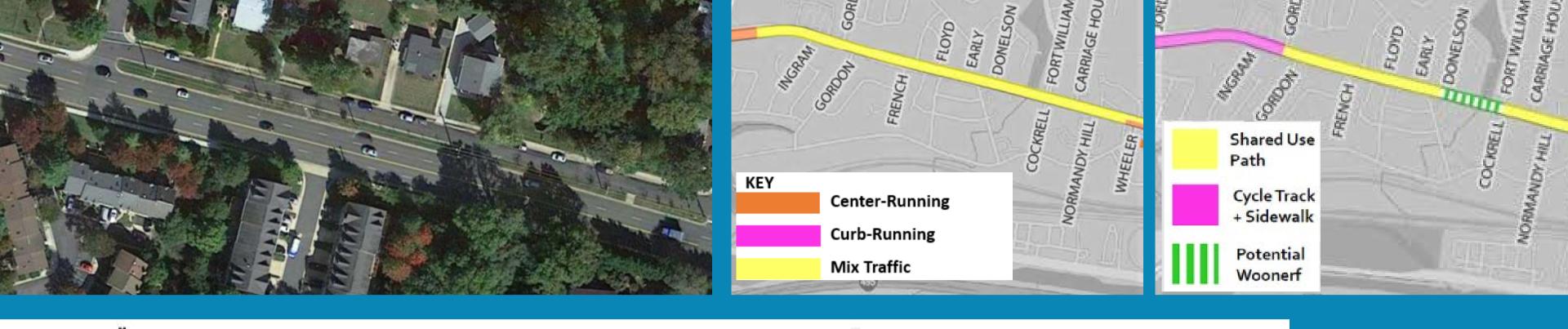


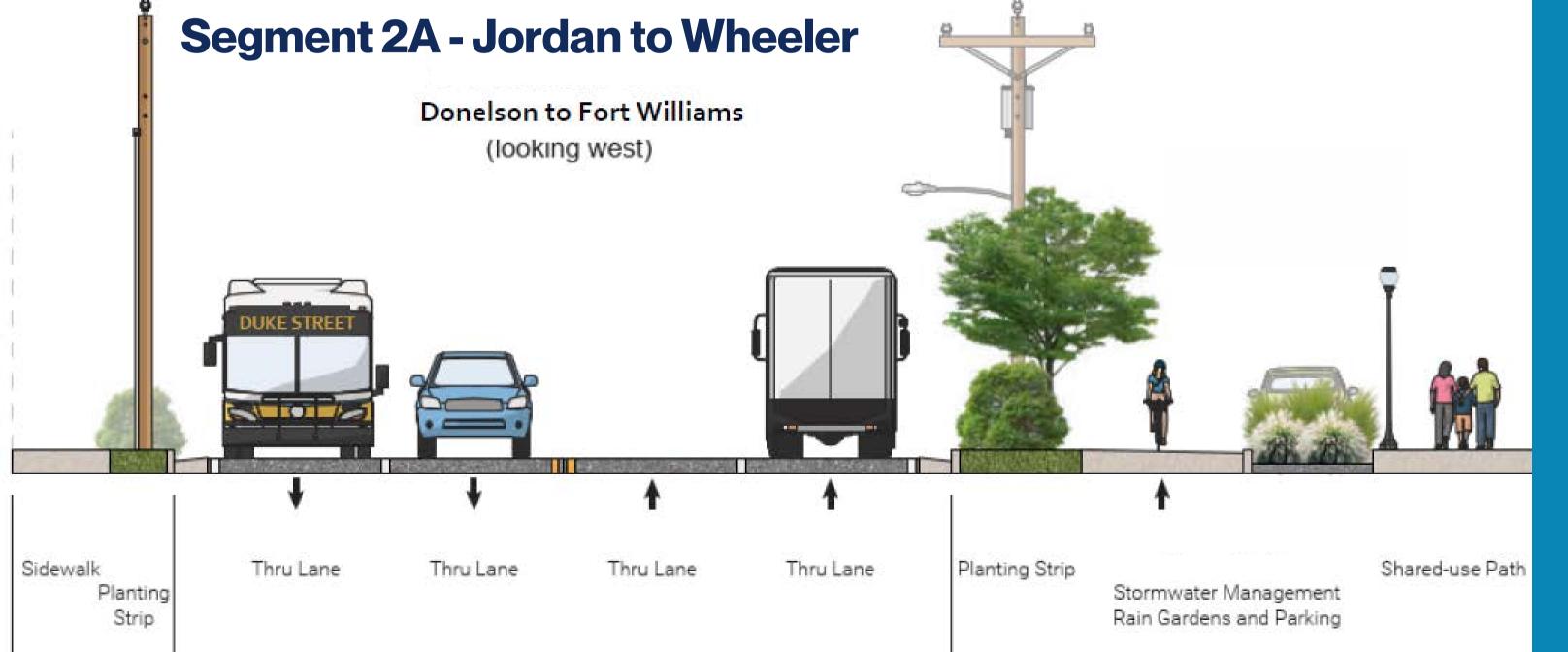
AG Curb Feature Recommendation Concept Y

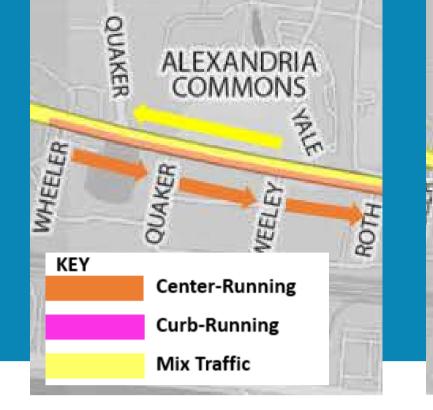
- Map is showing **north side** improvements
- Preference for separated ped/bike facilities
- Options in constrained right of way
- Recognize need to work with **service road** communities to refine options

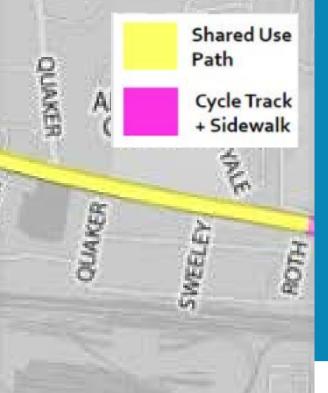






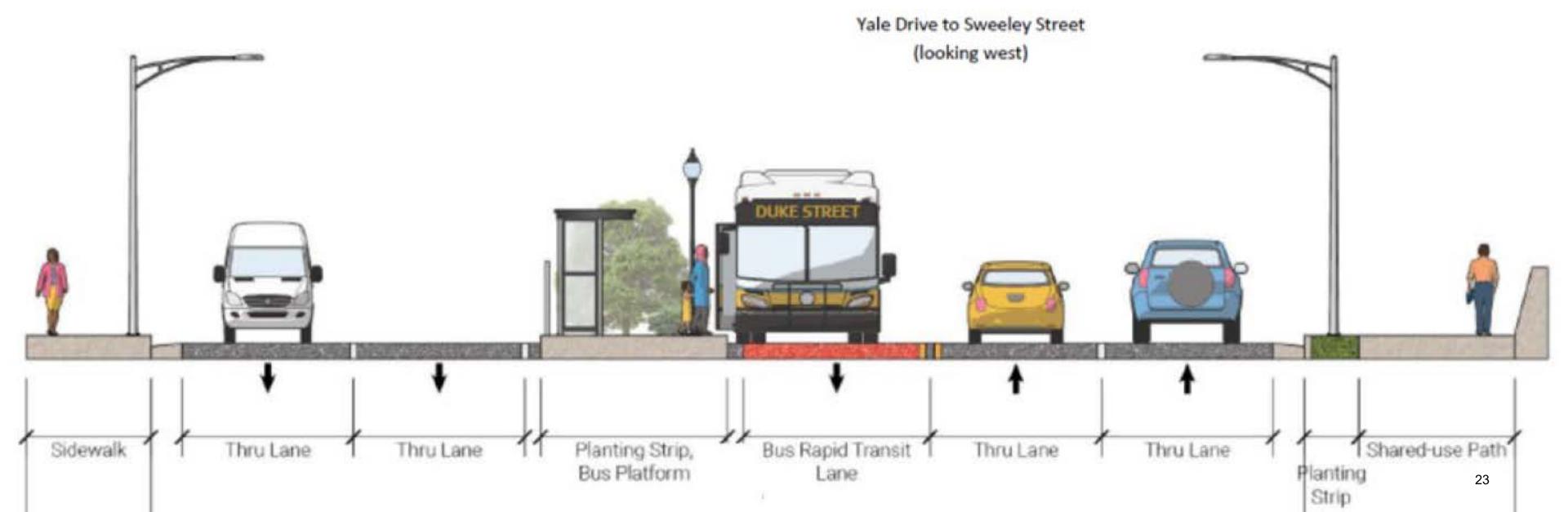








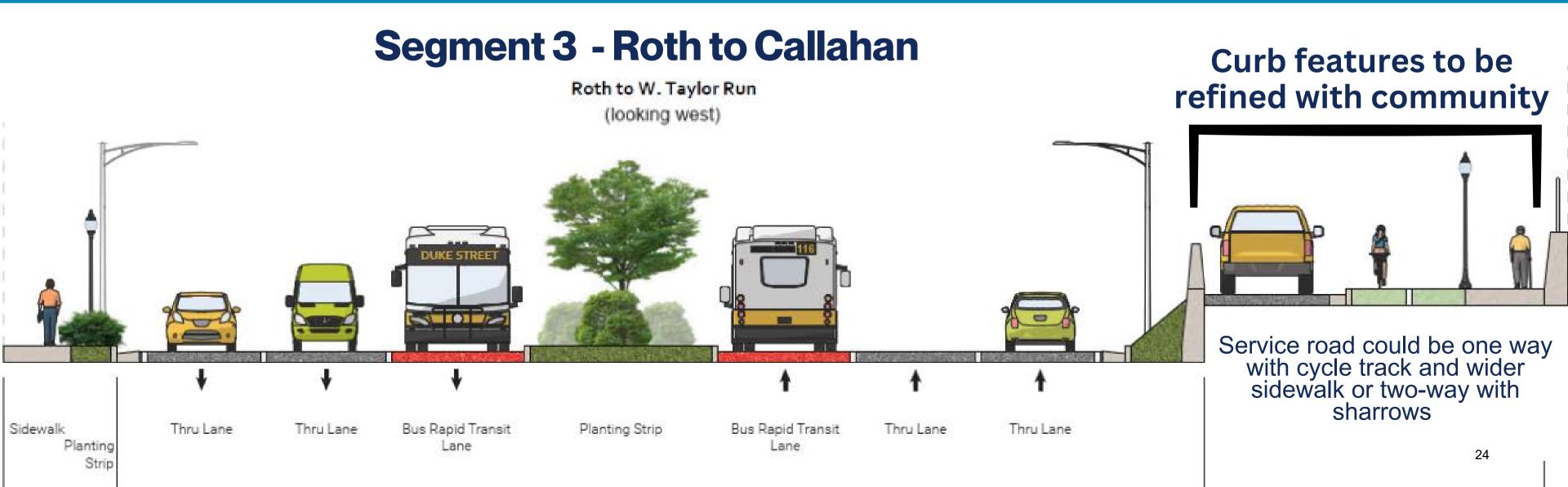
Segment 2B - Wheeler to Roth













RENDERING - Duke Street at North Pickett Street - Facing West

RENDERING - Duke Street at West Taylor Run - Facing East



Key Takeaways - AG Recommended Concept



UP TO 9.5 MINUTES IN TRAVEL TIME SAVINGS FOR BUS RIDERS



UP TO 5 MINUTES
TRAVEL TIME SAVINGS
FOR VEHICLES



70% REDUCTION IN
LEFT TURN CRASHES
CORRIDOR-WIDE



50% REDUCTION IN PEDESTRIAN CRASHES AT 29 INTERSECTIONS

AG Recommendation - Long Term

- The long-term plan for the corridor should include center running bus lanes for the entirety of Duke Street with separate spaces for pedestrians and cyclists.
- This long-term plan would be partially dependent on redevelopment and available funding and should be assessed further during the Duke Street Small Area Plan process.





Service Roads





What we're hearing







Cost & Funding

(Phase I)

- Project Funding = \$87m
- 10% Design Cost Estimate = \$97m
 - \$60m = design + construction in today's dollars
 - \$27m = contingency
 - \$10m =escalation

*AG Recommendation provides prioritization if project needs to scale back

East end
 service road
 conversion
 concerns about
 access and
 travel times



Duke Street service road east of ETR facing east

Service Roads

• Staff will continue to work with community to discuss service road design

Future Council action <u>IF</u> conversion to one-way advances



 Stop consolidation saves at most 3.5 minutes of total 9.5 minute
 PM peak travel time savings per trip

Stop Spacing

 73% of people at pop-ups and 76% of feedback form respondents supported spacing proposals

Current & Future bus riders

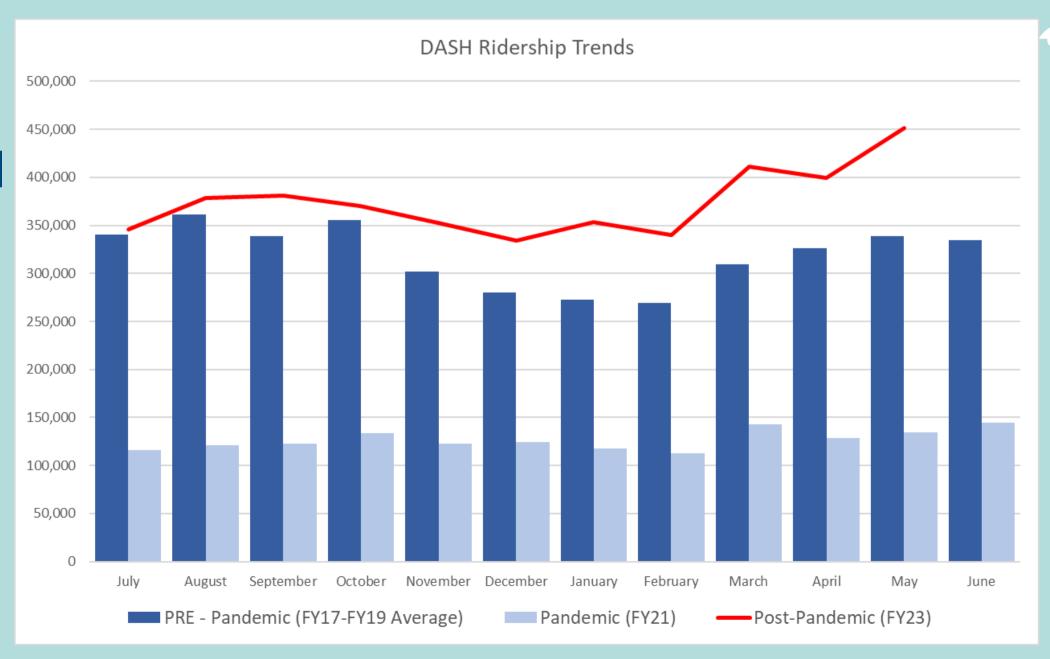
Average weekday boardings along the corridor are 3,000+


Projections for bus ridership increases show 2x riders, per FTA

model

Current PM bus travel
 time = 25 mins


 Projected PM bus travel time = 16 mins





Process and and Timeline

- 2-year process to check-in with community and revision
- Project delivery is important to support already planned growth
- Delay will increase costs, which will decrease scope



Next Steps & Future Council Action

Next Steps

2023

2024

2025

2026

2027

- FinalizeConcept
- Survey
- Begin Design

- Design
- Duke SAP
- Council
 Action on
 Final Design*
- FinalizeDesign
- Right-of-way
- BeginConstruction
- Council
 Action to
 designate
 dedicated
 transit lanes*
- FinishConstruction
- Fully operational BRT



Questions & Comments