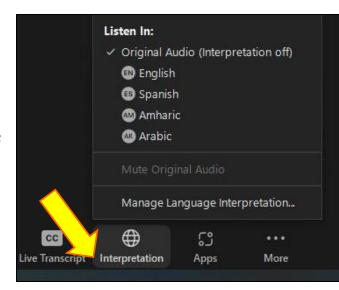
## Welcome! ¡Bienvenidos! እንኳንደህና መጡ! مرحبًا

The Zoning for Housing/Housing for All Community Meeting will begin at 6 p.m.

- ❖ For interpretation or captioning services, please select the option at the bottom of your screen. Presentations can be found at alexandriava.gov/Zoning
- ❖ Para servicios de interpretación o subtitulado, seleccione la opción en la parte inferior de la pantalla. Las versiones traducidas de la presentación se pueden encontrar en alexandriava.gov/Zoning
- ❖ ለትርጉም ወይም የመግለጫ ጽሁፍ አገልግሎቶች እባክዎ ቋንቋዎን በጣያ ገጽዎ ግርጌ ይምረጡ። የሁሉም ዝግጅቶች የተተረጎሙ ስሪቶች በalexandriava.gov/Zoning ላይ ሊገኙ ይችላሉ።
  - ❖ لخدمات الترجمة الفورية أو التسمية التوضيحية، يُرجى تحديد خيار في أسفل الشاشة. يمكن العثور على الإصدارات المُترجمة من العرض التقديمي على alexandriava.gov/Zoning





#### City of Alexandria, Virginia

## Zoning for Housing/ Housing for All Fall Community Meeting #2

September 28, 2023

6:00 - 7:30 PM

William Ramsay Recreation Center



# Housing Master Plan Tools to Address Affordability Need



#### Housing Master Plan Tools are extensive to promote:

- Preservation
- New Construction
- Rental Assistance
- Homeownership Acquisition Assistance
- Homeowner Rehabilitation Assessment

#### Technical Assistance Tools

#### Regulatory Tools Examples

- The City's Bonus Density and Bonus Height Program under Section 7-700 of the ZO
  - Developer provides affordable housing in exchange for added density
- The City's voluntary Affordable Housing Contribution Policy
- Zoning for Housing Draft Reforms, including Equity Statements.

#### Need Remains

- 15,500 Renters are cost burdened
- 3,500 Homeowners are cost burdened

## Proposal to add Zoning for Housing/ Housing for All Initiative to the HMP Toolbox



**Zoning for Housing** is a draft comprehensive proposal of zoning reforms with the goal of expanding housing production and affordability and addressing past and current barriers to equitable housing access.

Housing for All is the equity component of Zoning for Housing and will explore the extent of past discriminatory housing policies and any identified continued impact, especially on people of color and/or low-income.

## ZONING FOR HOUSING/ HOUSING FOR ALL

Housing for All: Slides 5-7

**Draft Zoning Reforms: Slides 9-27** 

**Exercise: Slide 28** 

**Upcoming Meetings: Slide 29** 

## Housing for All Work



- Researching past laws, policies and practices of housing discrimination.
- Researching Alexandria's communities today.
- Developing Equity Impact Statements for Zoning for Housing Initiatives
  - Incorporate measures as part of draft Zoning for Housing reforms to further facilitate principles of housing accessibility, affordability and availability for an All Alexandria.
  - Leverage related City tools to support building, sustaining and strengthening holistic communities throughout Alexandria – Housing, Education, Economic Development, Sustainability, Multi-modal transit, Health and other Neighborhood Services, adequate Infrastructure.
  - Incorporate Metrics to gauge progress

# Housing for All Housing for All Webpage and Research



- Housing for All | City of Alexandria, VA (alexandriava.gov)
  - A Timeline of African American Housing in Alexandria (Subcommittee and Dr. Krystyn Moon)
  - A History of Land Use Zoning and Restrictive Covenants in Alexandria (Dr. Krystyn Moon)
  - A Courageous Journey: A Guide to Alexandria's African American History (Source: Office of Historic Alexandria and VisitAlex)
  - A Map of Alexandria African American Neighborhoods (City of Alexandria Information Technology Department)
  - A List of African American Neighborhoods and related Oral Histories (Dr. Krystyn Moon and information from the Office of Historic Alexandria's Oral History webpage)
  - Race-Based Discrimination and Mortgages in Alexandria (Dr. Krystyn Moon)
- Work Continues

# Related Resources of the City's Office of Race and Social Equity (RASE) and the Government Alliance for Race and Equity (GARE)



- Race and Equity Toolkit (RASE)
- Equity Index Map (RASE)
- Race and Society Equity Terms (RASE)
- Advancing Equity in Housing, Land, Development (GARE)
- Racial Equity Action Plan Manual (GARE)

# DRAFT ZONING REFORM RECOMMENDATIONS

### Bonus Height Text Amendment





Visual depiction of "bonus height."

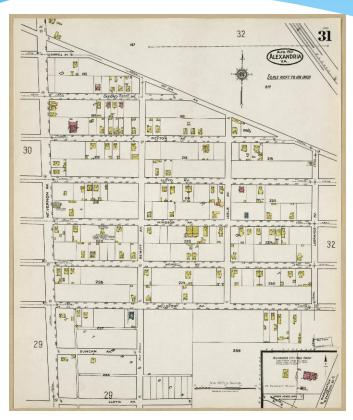
Not recommended for further consideration

This initiative would incentivize more use of Section 7-703 of the zoning ordinance that allows additional height in new residential projects in exchange for affordable housing. Current law allows the provision to be used in areas with a height limit greater than 50 feet, and the proposal is to allow it to be used in areas with height limits of 45 feet or more. A goal of the initiative is to expand housing choices and dispersion throughout more areas of the City in a manner that is harmonious to the surrounding physical context of the community.

**EQUITY IMPACTS:** Section 7-700 (Bonus Density Program) is an important tool to help expand housing production and affordability while also creating more opportunities for choice of housing types and location and more opportunity for affordability.

## **Historic Development Patterns**







Alexandria Square condominiums, Del Ray Year Built: 1940 Now zoned RB (townhouse)

1921 Map of Del Ray

## **Historic Development Patterns**



#### Our recommendation:

- Remove dwelling units per acre limitations in multifamily zones to allow smaller unit sizes within the same development envelope. Removing the dwelling units per acre limits as well as the average unit size in some zones, this could increase unit production by an estimated 1.5 to 2.5 units in some projects.
- Remove zone transition setback requirements, which require additional setbacks when commercial buildings are proposed on land adjacent to residentially zoned parcels; and
- Implement the Zoning for Housing townhouse zone recommendations.

#### For the future

- Simplifying the ordinance and adding flexibility
- Creating design guidelines for traditional neighborhood development
- Consider the Neighborhood Conservation District tool to preserve our best examples of building types not currently being constructed.

**EQUITY IMPACTS:** These recommended zoning changes would diversify housing options, including housing unit size, for all income-levels and allow low-scale multifamily developments that would likely provide housing opportunities for lower income households.

# Residential Multi-family (RMF) Zone Analysis





ParcView II
Illustrative Rendering



Witter Place
Illustrative Rendering



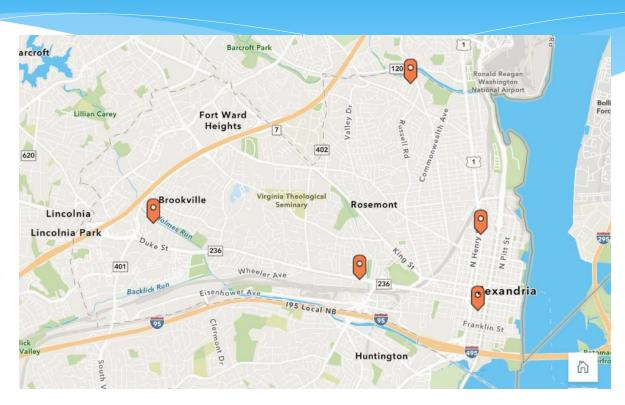
The Heritage
Illustrative Rendering



Samuel Madden Redevelopment
Illustrative Rendering



Elbert Aveune
Illustrative Rendering



From the online story map for the RMF Zone analysis, showing the affordable housing projects approved with the RMF zone tool.

## Residential Multi-family (RMF) Zone Analysis

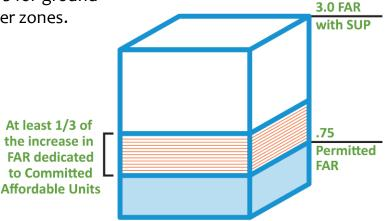


What we found: Projects that meet the enhanced affordable housing requirements of the RMF zone can be compatibly located on sites planned for medium and high density residential development, as well as other specific locations. The existing RMF zone already allows development at smaller scales, but the economics of affordable housing generally require higher densities to move forward, so a second, lower FAR version of the RMF zone would be not helpful. The zone currently requires SUPs for ground non-residential uses that are permitted by right in other zones.

The RMF zone works by providing a substantial density bonus along with a requirement for committed affordable housing

#### Our recommendation:

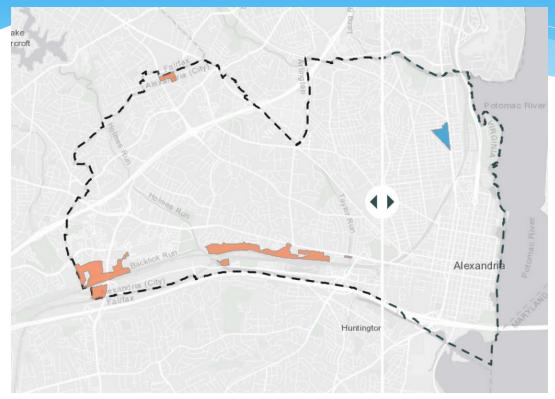
- Amend the Housing Master Plan to establish general intent for RMF rezonings.
- Amend the RMF zone to expand the uses permitted by right on the ground floor of RMF buildings, consistent with other zones.

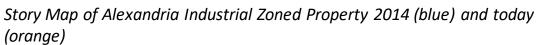


**EQUITY IMPACTS:** The recommendation will make it clear that this important tool, and the density it requires, is suitable in many locations around the city.

## **Industrial Zone Analysis**





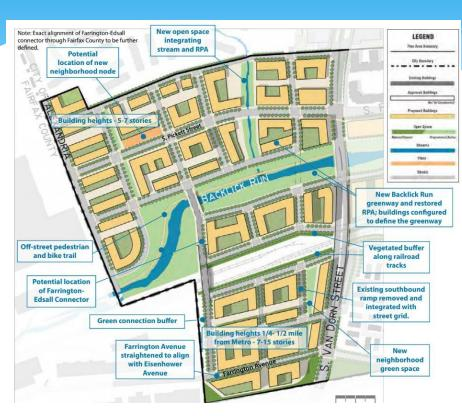




Recent industrial building constructed on Pickett Street

## **Industrial Zone Analysis**





Plan for redevelopment of industrial zoned land in Eisenhower West

#### What we found:

- Many buildings in industrial zoned land have uses like retail, exercise studios, offices, and even churches, that are compatible with housing. But the sites and buildings are developed in a way that's pedestrian unfriendly and anti-urban.
- The ordinance doesn't prevent RMF zone requests from being considered.
- The lack of urban design performance standards for new industrial buildings can impede the transition to the mixed-use walkable future that is planned.

What we recommend: Add site and building criteria to the Industrial zone to require new buildings to be compatible with any potential future residential/pedestrian-scale development.

**EQUITY IMPACTS:** The recommendation paves the way for planned new housing to be built, with requirements for affordable housing, and ensuring that quality of life is consistent with other areas of the City.

# **Coordinated Development Districts (CDDs)** and Affordable Housing





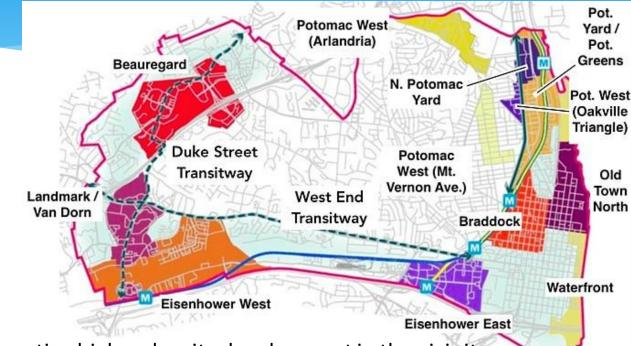


PRGS, Old Town North

**Our recommendation:** When the City approves density above that provided by small area plan through a CDD, one-third of that additional density should be committed affordable units. This policy would also clarify that the City's affordable housing bonus density program applies to CDDs.

**EQUITY IMPACTS:** The recommendation ensures that affordable housing is "first in line" when density increases are sought in these areas.

## **Expansion of Transit Oriented Development**



Many of the small area plans approved since 2000:

- Follow a principle of locating higher density development in the vicinity of high capacity transit, including Metro and bus rapid transit;
- Allow for over 50,000 additional units (above existing), of which about 15,000 have their required approvals but are not yet built;
- Our forecast of housing construction in the city is about 11,000 units over the next decade.

## **Expansion of Transit Oriented Development**

#### Specific challenges of transit-oriented development:

- Land is more costly (+/- 25% higher than other comparable areas).
- Higher density construction types (steel and/or concrete) are also more costly.
- Urban blocks are more constrained and more challenging to develop.
- While bonus density and/or height are an option, there are often some market limitations. For example, developers generally do not want to deliver more than 350-450 units/building because of market conditions/absorption rates.
- Parking (underground or structured) can be a limit to additional units both because of cost and space limitations.
- The planned priority transit corridors in Alexandria West and the Duke Street corridor present an opportunity to add more market rate and affordable housing.

**EQUITY IMPACTS:** Potential to expand housing options, including affordable housing, in areas with high levels of transit service.

### **Office to Residential Conversions**









Park + Ford



The Oronoco



The Foundry

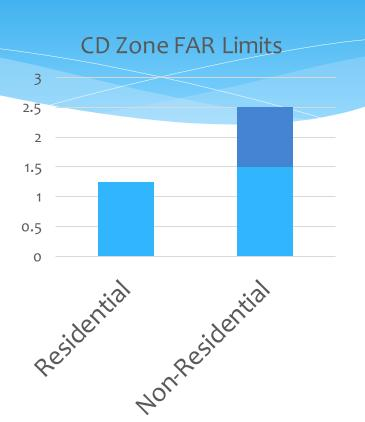


### Office to Residential Conversions



Our recommendation: Continue to support conversions of older, obsolete buildings. Prioritize for retention office buildings that are competitive or where City policies or plans call for non-residential development in that area. Establish a City Council policy, possibly memorialized in the Housing Master Plan, affirming that conversions should use Section 7-700 to increase the residential density on the site, in exchange for affordable housing.

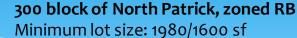
Work with Office of Climate Action and the City Attorney to develop conversion standards for Green Building. Continue to looks for barriers to desirable conversions and for opportunities to increase support for affordable housing.



**EQUITY IMPACTS:** The recommendation ensures that affordable housing is "first in line" when conversions require additional density to be completed.





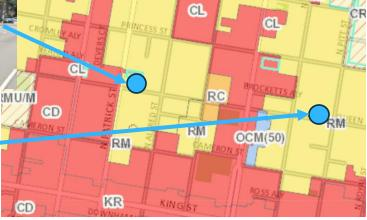


Required open space: 800 sf

FAR: 0.75

Heights 30-45 feet







300 block of North Pitt, zoned RM

Minimum lot size: 1452 sf Required open space: 35%

FAR: 1.5

Heights 35-45 feet

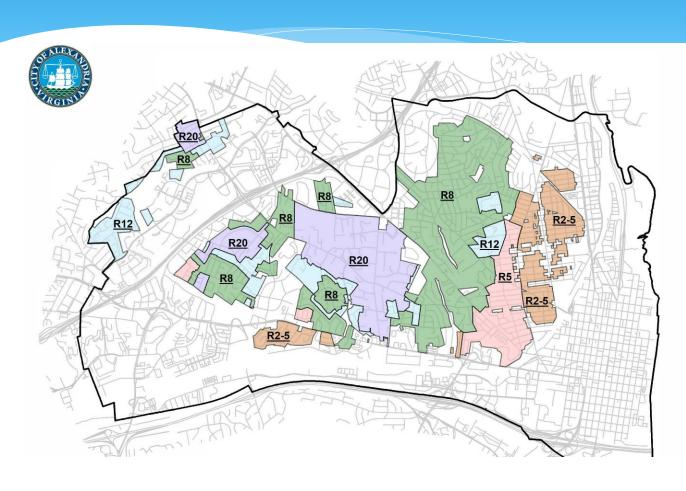


## **Townhouse Zoning Analysis**

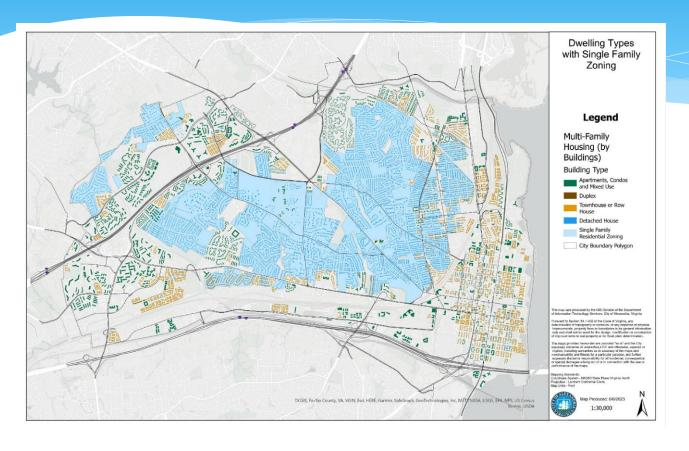
#### Our recommendation:

- Establish lot requirements based on location and similarity of lot size/pattern/configuration instead of housing type. (Apply RM townhouse standards to all properties in Old Town where townhouses are permitted, including when reviewing single and two-unit dwellings on narrow lots).
- Establish contextual front setback requirements for townhouse zones and for residential development in commercial zones City-wide
- Eliminate side yard setback requirements for lots 25 feet in width or less
- Establish 35 percent open space requirement across all townhouse zones and for residential uses in commercial zones
- Apply the same parking approach that is recommended in the single family zoning recommendation (Eliminate off-street parking requirements for single-unit, two-unit or townhouse dwellings within the Enhanced Transit District and require one space per dwelling unit for dwellings outside the Enhanced Transit District).

**EQUITY IMPACTS:** Removing inconsistencies would grant homeowners similar rights to those granted by the RM zone.



Single-family zones account for 5.17 square miles or 34% of the total land area of the city. The single-family zones are R2-5, R5, R8, R12 and R20.



Housing units in Alexandria by type and location

#### What we recommend:

Staff has developed two options for the number of housing units to be permitted in single family zones (Option 2 is recommended):

**Option 1:** Add the opportunity to construct two-unit dwellings in the R20, R12, R8, and R5 zones and three to four multi-unit dwellings in R2-5 zone. An estimated 66 new residential buildings would be developed over a 10-year period containing an estimated 150 units.

OR

**Option 2:** Add the opportunity to construct two-unit and three to four-unit dwellings in the R20, R12, R8, R5, and R2-5 zones. An estimated 66 new residential buildings would be developed over a 10-year period containing an estimated 178 units.

(Continued next slide)

#### What we recommend (continued from previous slide):

Staff has developed two options for parking requirements for single family zones (Option 3 is recommended):

#### Option 3:

- No minimum parking requirements for dwellings with up to four units within the enhanced transit area.
- Minimum 0.5 parking spaces per unit for dwellings up to four units beyond the enhanced transit area.

#### Option 4:

- Minimum 0.5 parking spaces per dwelling unit for dwellings with up to four units within the enhanced transit area.
- Minimum 1.0 parking spaces per dwelling unit for dwellings with up to four units beyond the enhanced transit area

(Continued next slide)

What we recommend (continued from previous slide):

Staff recommends deleting "family" from the zoning ordinance, with occupancy solely based on capacity as determined by statewide building code. Some nomenclature changes will also be required to implement this recommendation (i.e., "single family" detached dwelling might become "single unit" detached dwelling).

Staff recommends an amendment to a policy statement contained in some 1992 chapters of the Master Plan. That policy statement states that densities in single family residential neighborhoods should not be increased. Staff believes that our housing and planning policies have evolved since 1992 such that the overall goal of supporting and protecting residential neighborhoods is no longer dependent on strict adherence to one dwelling unit per lot.

**EQUITY IMPACTS:** Broaden the housing and population diversity in single family areas. Create a zoning ordinance that no longer recognizes some family structures rather than all of them.

## What are the next steps?



**September 5:** Joint Planning Commission/ City Council Work Session, City Hall (draft recommendations released).

**September 14:** Community meeting, Beatley Library

**September 23:** City Council Public Hearing, City Hall (opportunity to comment)

September 24: City Council Town Hall (opportunity to comment) Location coming soon.

September 28: Community meeting, William Ramsay Recreation Center

October 12: Community meeting, Charles Houston Recreation Center.

October 14: City Council Public Hearing, City Hall (opportunity to comment)

October 21: City Council Town Hall (opportunity to comment) Location coming soon.

**November 1:** Planning Commission Public Hearing on Zoning for Housing, City Hall (opportunity to comment)

November 14: City Council Public Hearing on Zoning for Housing, City Hall

November 18: City Council Public Hearing on Zoning for Housing continued, City Hall

November 28: City Council Meeting, City Hall (scheduled vote on Zoning for Housing reforms)

## **Exercise**



In-Person Audience: Please try to coordinate a group response to each question.

- Two Questions for Your Group:
  - ☐ Do you have suggestions on modifications to the proposed reforms or suggestions for additional reforms?
  - What are your thoughts on how to approach the City's affordable housing needs in the future, noting that there are a significant number of existing Alexandria households who are cost burdened.
- Online Audience: Please feel free to answer each question individually in the "Q&A" icon on the Zoom screen.

Karl W. Moritz, Director

<u>Karl.Moritz@alexandriava.gov</u>

Nancy J. Williams, Assistant Director

<u>Nancy.Williams@alexandriava.gov</u>

Webpage:

