Alex West

Environmental Policy Commission Plan Update

March 18, 2024

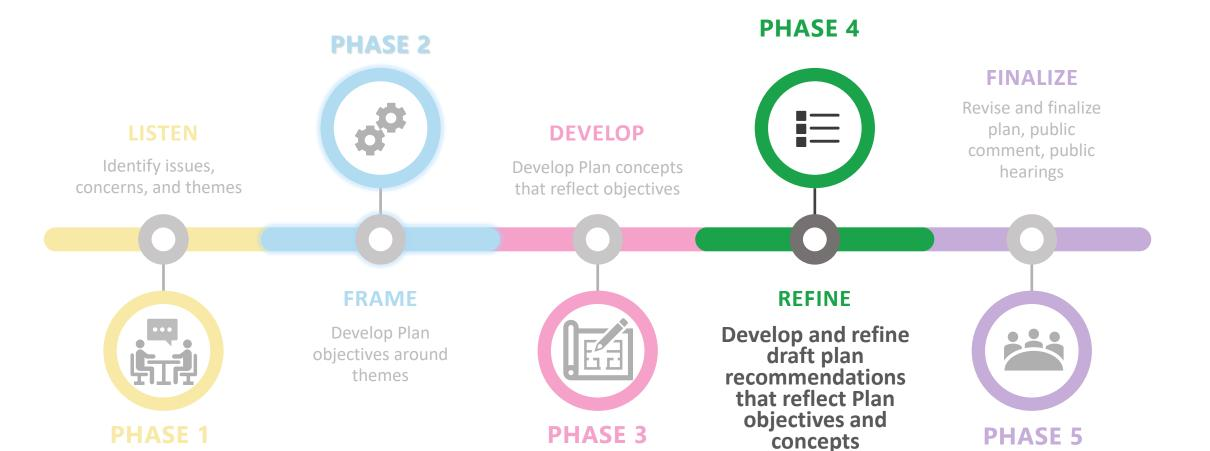
Agenda

- 1. Process Recap
- 2. Schedule
- 3. Plan Area + Context
- 4. Community Engagement Summary
- 5. Sustainability + Infrastructure Highlights
- 6. Sustainability Draft Recommendations
- 7. Consistency with ECCAP (2023)
- 8. Discussion + Next Steps





Process Recap





Schedule

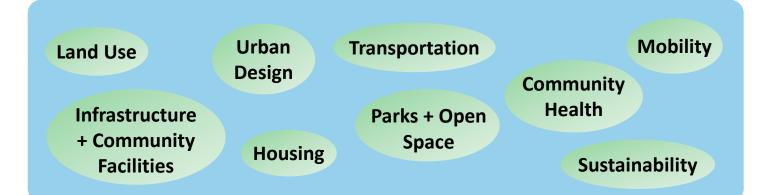
What have we done so far?

What's next?

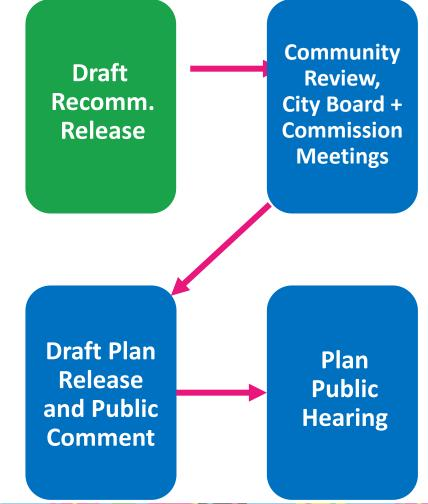
NOVEMBER 2022 – DECEMBER 2023



What have we discussed so far?



MARCH 2024 – SEPTEMBER 2024



Community Engagement

- Engaged over 1,500 community members and over 30 community organizations
- Provided interpretation and translation in six languages
- Prioritized engagement in key areas where residents are most at risk of displacement
- Facilitated events with youth, renters, non-English speaking residents, residents of color, aging condo communities, and faith communities

- **41**) Meetings with Community Organizations
 - 40) Pop-Ups
 - 9 Meetings with Tenants and Owners
 - **7** Community Meetings
 - **3**) Open Houses
 - **2** Community Polls
- **2**) Online Open Houses





Plan Area - Context

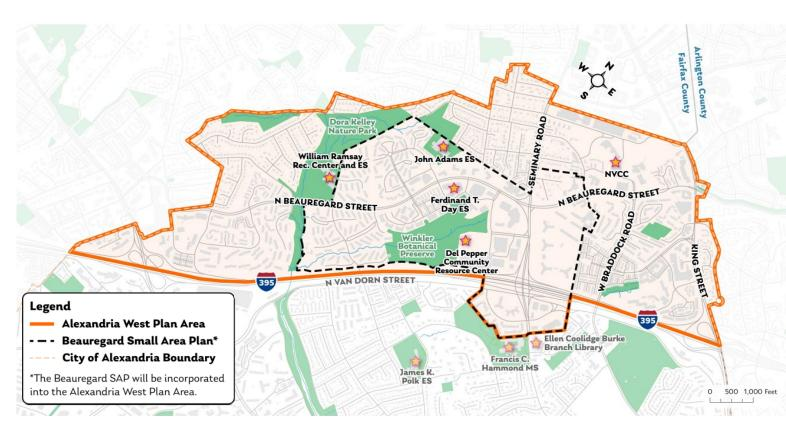
1,260 Acres - 13% of City

17% of City's population

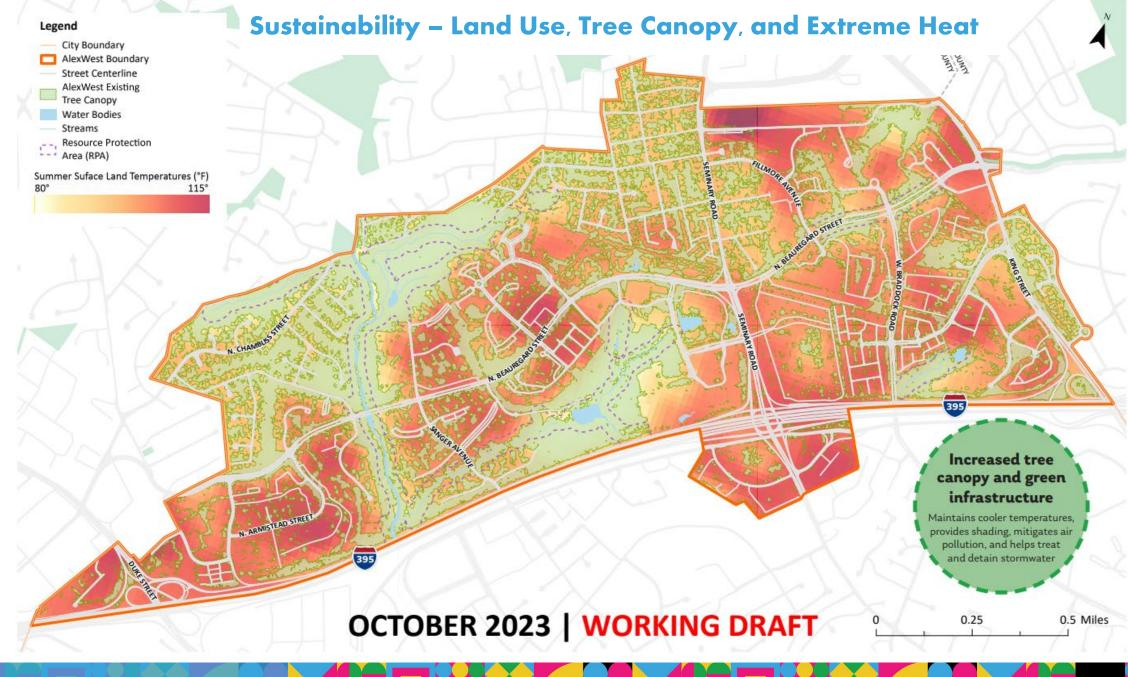
38% of City's Market Affordable Units

713 Committed Affordable Units

132 Acres existing public parks



~160 Acres of surface parking and commercial uses in Focus Area











How can the Plan Affect Change on Sustainability?

| Impervious Surface | Tree Canopy | Green Building | Stormwater | Mobility |
|--|--|--|---|--|
| Reduce impervious surfaces through Land Use Strategy | Require minimum tree canopy percentage | 100% of new buildings will be energy efficient | 100% of new buildings will treat stormwater onsite | Maximize use of transitSafe street design |
| Encourage pervious materials | Minimize loss of existing trees | Consistency with latest Green Building Policy | Improve water quality, including in the RPASlow runoff | Opportunities for biking and walking Reduce GHG emissions |











March 2024 | Working Draft



Land Use - Housing Strategy

Focus Area

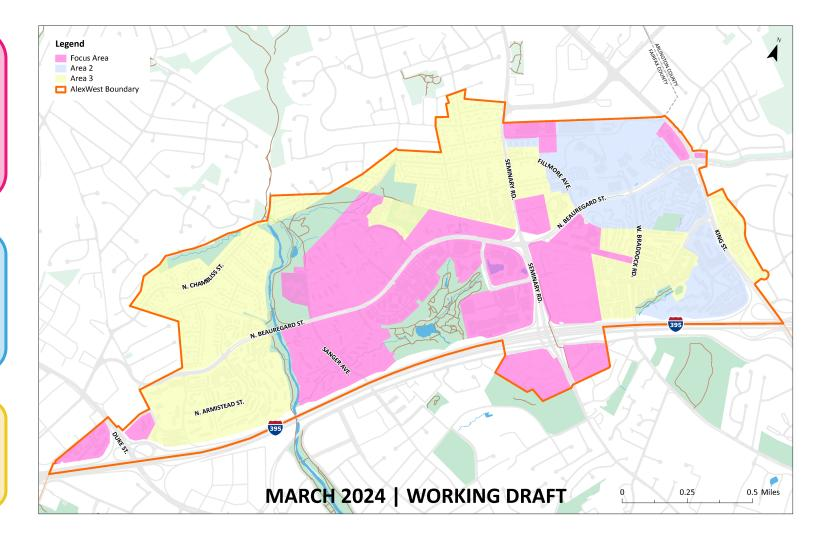
New development and redevelopment will be prioritized on surface parking and in commercial areas to minimize displacement

Area 2

New development and redevelopment will be subject to criteria established in the Plan

Area 3

New development will proceed based on existing City policies



Sustainability, Infrastructure, and Community Facilities Recommendations

Tree Canopy

43. Development will provide on-site tree canopy consistent with applicable City policies at the time development is submitted for review. If the required tree canopy cannot be met on-site, trees may be planted off-site by the developer within the area depicted on Figure 1 ("Land Use Strategy Map") in which the development is located, or in comparable locations as approved by the City.



Sustainability, Infrastructure, and Community Facilities Recommendations

Green Building, Energy Efficiency, + Stormwater Management

- 44. Development will comply with the City's Green Building Policy at the time development is submitted for review.
- 45. Development by large property owners will explore opportunities for the implementation of district-wide sustainability measures and approaches.
- 46. Development will provide the required infrastructure for development and will incorporate all applicable City sustainability policies and practices.



Consistency with Energy & Climate Change Action Plan (2023)

Reducing GHGs

- New bike, pedestrian, and street connections to increase multimodality
- All new buildings to be 100% energy efficient and lowered emissions

Increasing Resiliency

- All stormwater treatment to be done onsite and not add to current capacity
- Increase tree coverage for shading, stormwater management, preservation

Climate Equity

- Redevelop parking lots with urban heat island effect disproportionately affects communities of color
- Equitable access to new and existing parks













Discussion + Next Steps



Community
Meeting #8
Draft Plan Recs

-Online Engagement

-City Boards + Commissions

-Feedback Sessions



Community
Meeting #9
Draft Plan Recs

Transportation Study
Land Use/
Development



-Community Input

-Draft Plan Highlight Videos

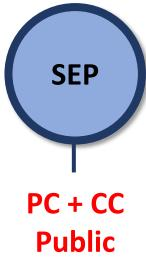


Community Meeting #10

Draft Plan Release



-Community Input



Hearings

Input from
Environmental
Policy
Commission